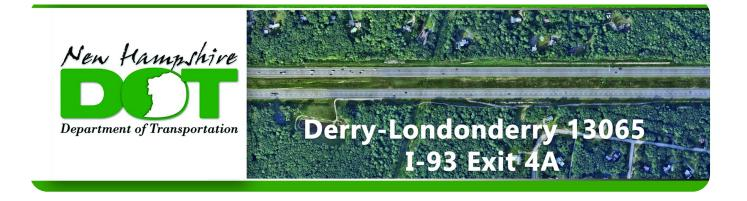
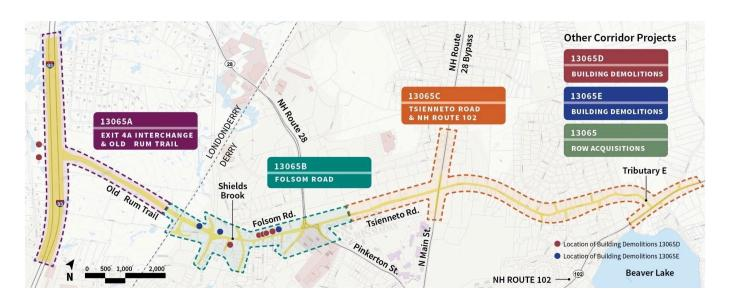
Derry-Londonderry 13065 I-93 Exit 4A

Home About
Updates and Materials
Public Meetings
Contact Us



https://www.i93exit4a.com/ Page 1 of 4

Design and construction of a new interchange for Exit 4A on I-93 in Londonderry, about a mile north of Exit 4, to provide access to only the east side of I-93. The work on I-93 is approximately 1 mile long. This project also involves constructing a new Connector Road (to be known as Old Rum Trail) between the interchange and Folsom Road in Derry and making upgrades to Folsom Road, Tsienneto Road, and NH Route 102 (Chester Road).



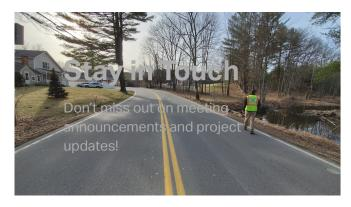
Project location map showing the 3.2-mile-long corridor between I-93 in Londonderry and NH Route 102 in Derry, divided into three major construction projects (13065A, 13065B, and 13065C), a Right-of-Way project (13065), and two building demolition projects (13065D and 13065E).

https://www.i93exit4a.com/ Page 2 of 4









If you would like to print this page, please click the button below.

Print Page

Derry-Londonderry 13065 I-93 Exit 4A

Made with Squarespace

Stay in Touch

Questions or Comments?

Please email us at Exit4A@dot.nh.gov or contact us here.

You can also

https://www.i93exit4a.com/

.

sign up for email updates here.

https://www.i93exit4a.com/ Page 4 of 4